

## Berkshire Local History Association AGM

Saturday 25th March 2023

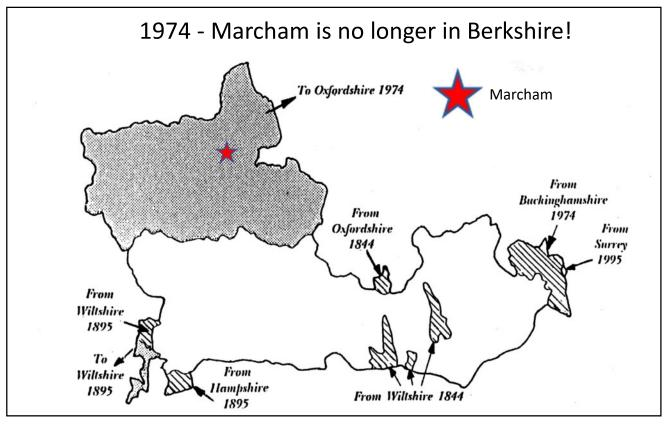
1

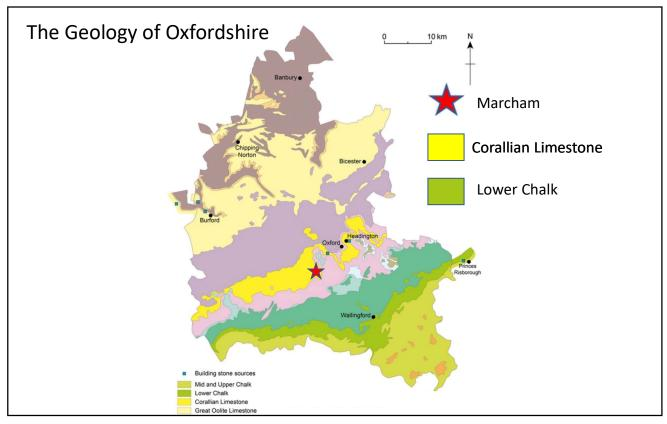
### The Marcham Society



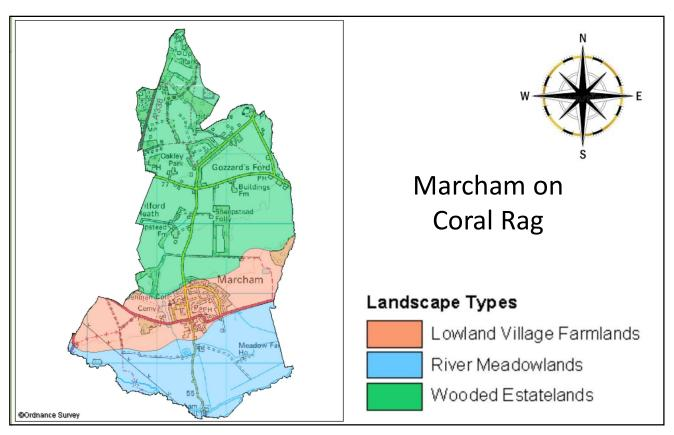
The History of Marcham

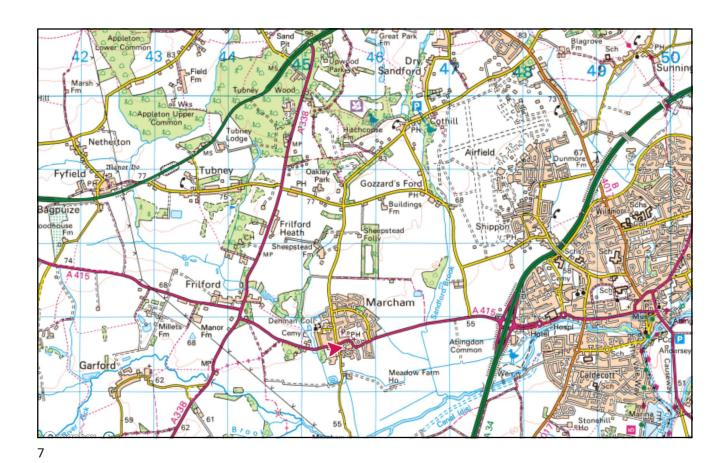


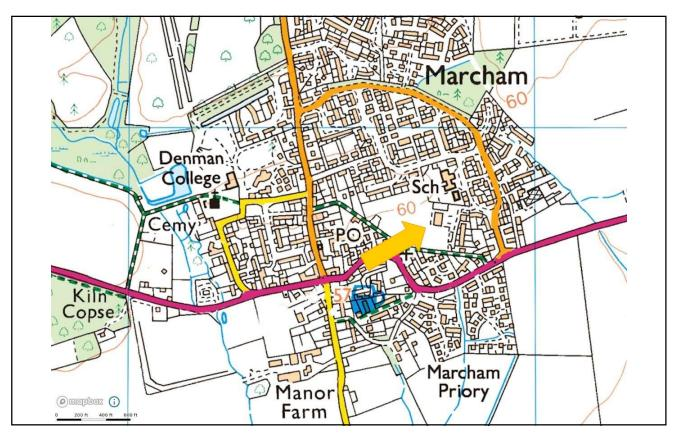












## Marcham in the Past



Ammonite found in Marcham by W.J. Arkell in 1940 and now on display in the Oxford University

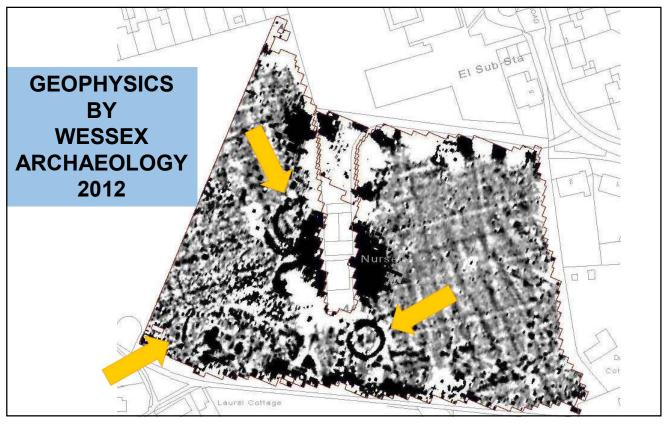
Museum of Natural History

Oxfordian Age (Jurassic Period) (157.3 – 163.5 Ma B.P.)

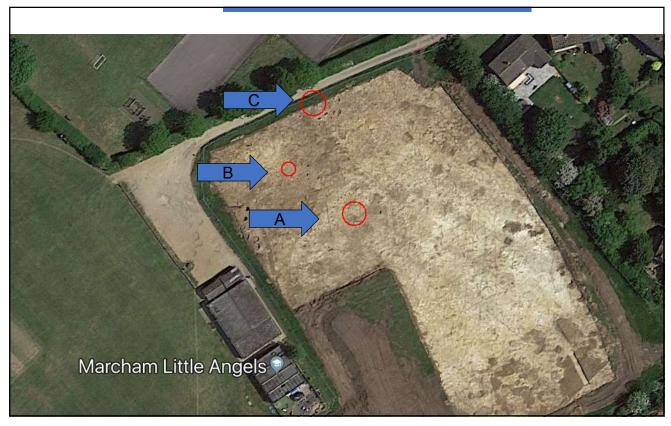
Aspidoceras (Euaspidoceras) heersumense Arkell

9






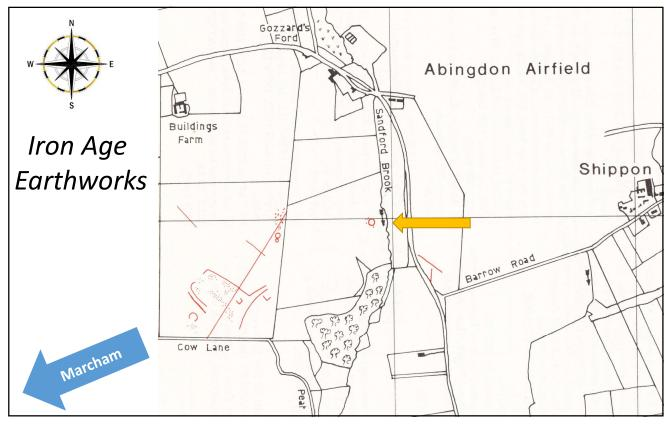


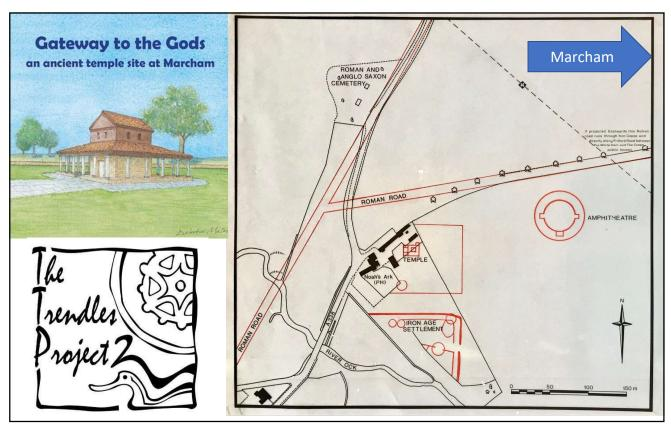




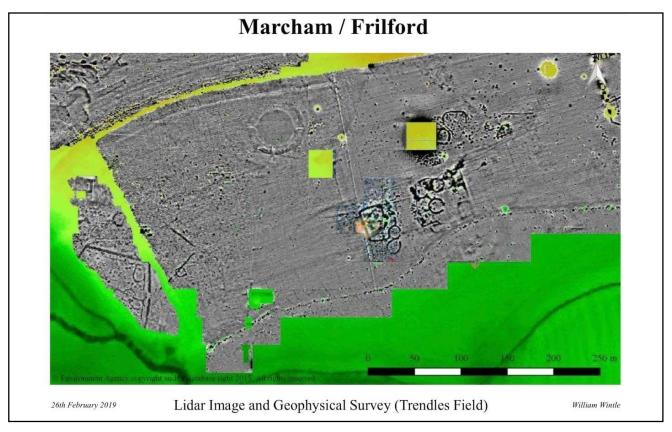


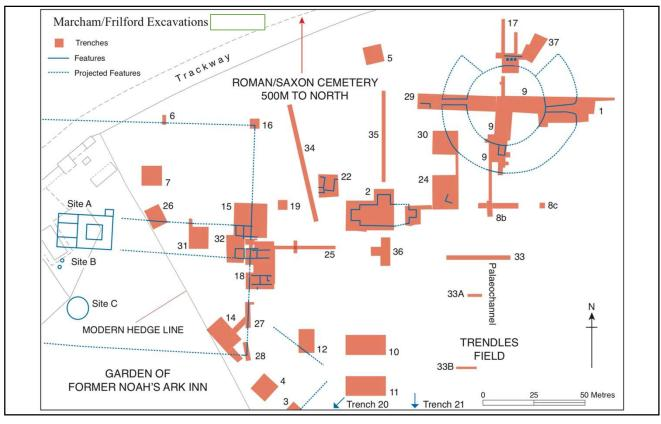










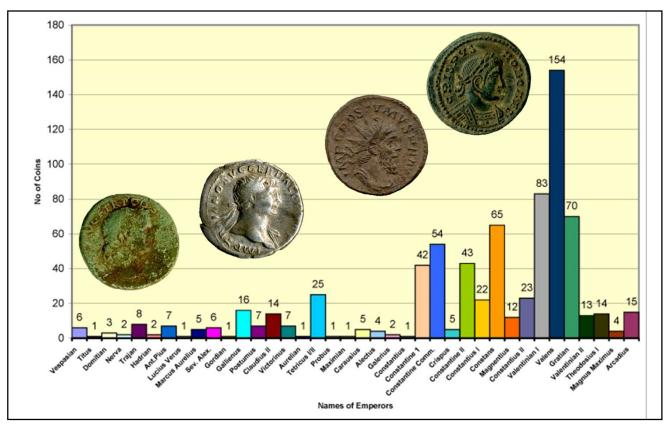




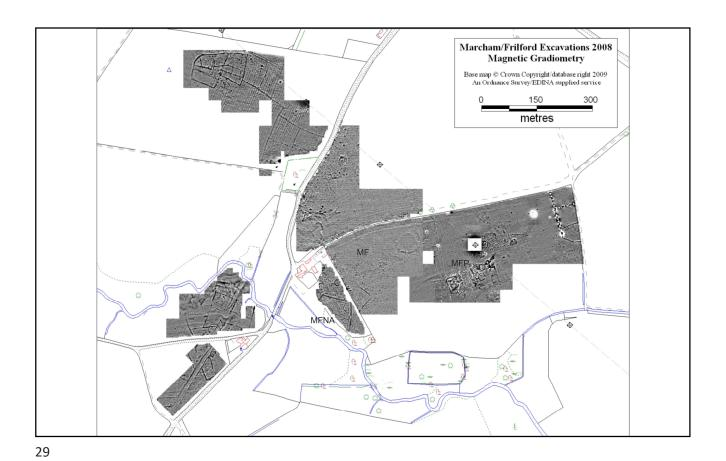


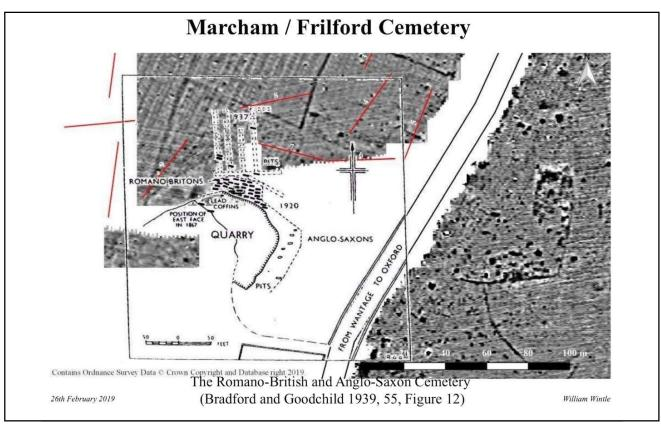












#### **Marcham / Frilford Cemetery**

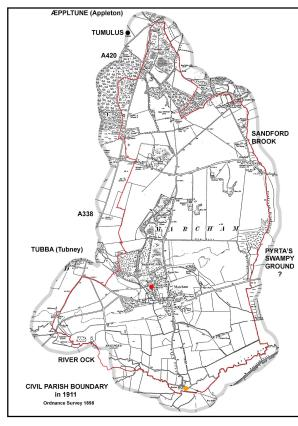


Trench 7 (Cass and Ford 2008, Plate 2) 26th February 2019



Trench 1 (Cass and Ford 2008, Plate 1)





# Marcham Saxon Parish boundaries in 965AD

His metis prefatum rus hinc inde giratur.

Pis is para fiftig hida land gemæra to Merchamme Ærest of Eoccan on mæne mor of mæne more up on hwite more of hwite more on heafoces hamme of hæuokes hamm on Tubba forda of Tubba forda andlang mores to Æppeltune on pone broc of pæn broce on pone pæð of pane pape on pone ealdan hege of pan ealdan hæge on pyrtan more of pyrtan more pæt eft on Eoccan

Anno dominice incarnationis .dcccclxv. scripta est hec carta

This is the boundary of the 50 hides at Marcham

- 1. First from the Ock to the swampy land that is in common occupation
- 2. From Common Moor or Swamp to the White Swamp
- 3. From White Swamp to Hawk's Enclosure (Hawksham)
- 4. From Hawksham to Tubba's Ford
- 5. From Tubba's Ford along the Swamp to Appleton to the Brook.
- 6. From the Brook to the Path
- 7. From the Path to the Old Hedge
- 8. From the Old Hedge to Pyrta's Swampy Ground
- 9. From Pyrta's Swamp then again to the Ock

Appletion Appletion Will Eaton Wi

## Marcham in Domesday (1086)

Marcham

The first in abbatta T. R. E. sed. & geta regi.

Ipsa abbatta ten enterceba. Sep tenut francecha no.

T. R. E. se desa p. xc. hid. moso p x. hid. Tra. e x. car. In

dnio sunt. iii. car. 7 xoiii. uilli 7 x. bord cu. x. car. Ibi ecda

701. serui. 7 molin de. xv. sot. 7 c. ac pa.

De hac ora ten Anschil 1. his. Alumn tenut de abbe. 7 ibi

e in snio. 1. car. Too J. R. E. ualum. xii. lib 7 x. sot. Moso: and

35



#### MERCEHAM - Marcham

Ipsa abbatia ten[et] MERCEHA[M]. Se[m]p[er] tenuit.

IN MERCEHA[M] h[undre]d[um] T[empore] R[egis] E[dwardi] se def[en]d[it] p[ro] xx hid[is]. Modo p[ro] x hid[is].

Terra est x car[ucas]. In dominio sunt iii car[ucas], xviii vill[an]i, x bord[arii] cu[m] x car[ucas].

Ibi eccle[si]a, vi servi, molin[us] de xv sol[idis], c acr[ae] pasturae.

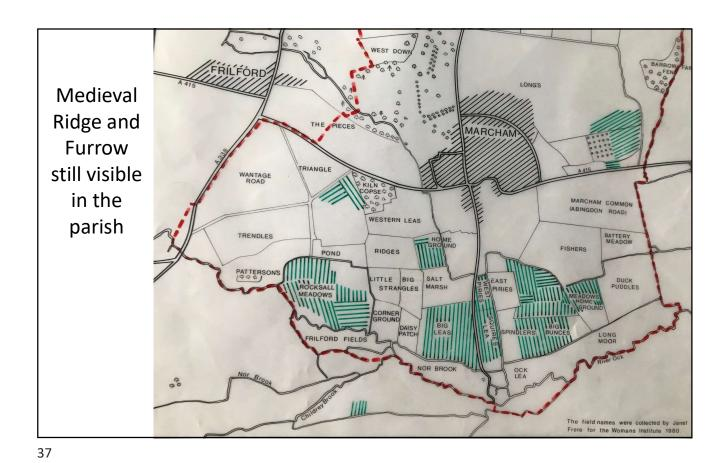
De hac t[er]ra ten[it] Anschil i hid. Aluuin[us] tenuit de abbe, ibi est in dominio i car[uca].

Tot[em] T[empore] R[egis] E[dwardi] valuit xii lib[ras], x sol[idas]. Modo tantum.


#### The Description of Marcham


#### Translation:

- The Abbey itself holds Marcham in the Marcham Hundred. It has always held it.
- In the time of King Edward it answered for twenty hides, now for ten hides.
- There is [land for] ten ploughs; in the domain there are three ploughs, eighteen villeins and ten smallholders with ten ploughs.
- There [is] a church, six slaves, a mill worth fifteen shillings, [and] 100 acres of pasture.
- Anschil [now] holds one hide of this land. [Before]
   Alwin held it from the Abbot. There is one plough
   in [that] domain.
- In all at the time of King Edward it was worth twelve pounds ten shillings in total. Now as much.





**MARCHAM** The three On the buildings Ordnance referred Survey Map to in in 1962 **Domesday** Shippo ABI Frilford Abingdon Common Church (blue) Marcham Hyde (yellow) Garford Sutton Wic Field Garford Field Mill (red)





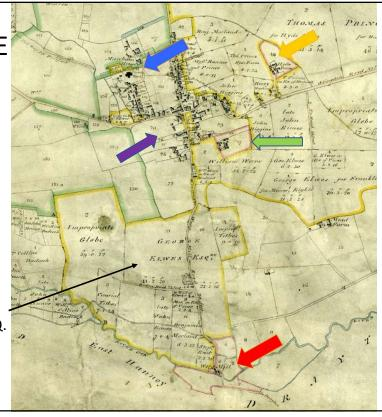






ENCLOSURE MAP 1818

> GEORGE ELWES ESQ.




Church (Blue)

Hyde (Yellow)

Mill (Red)

Priory (Green)

Dovecot (Purple)



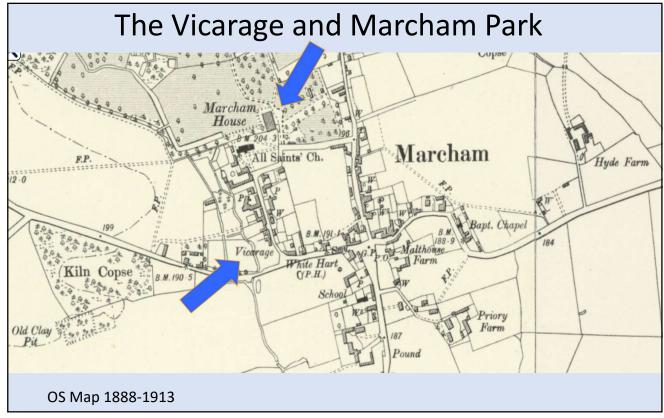
## The Buildings today

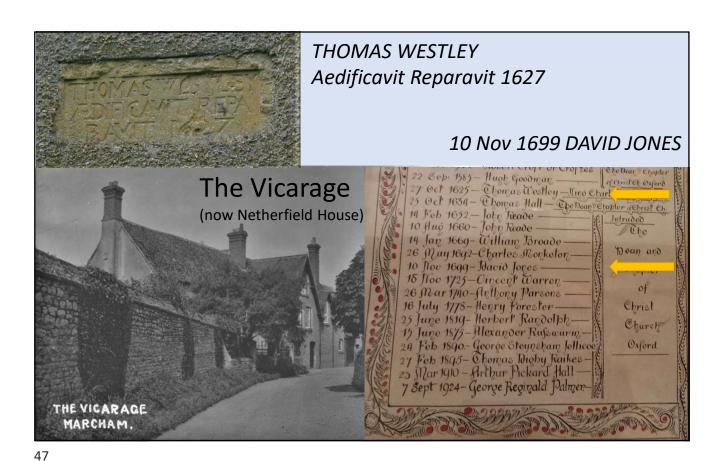






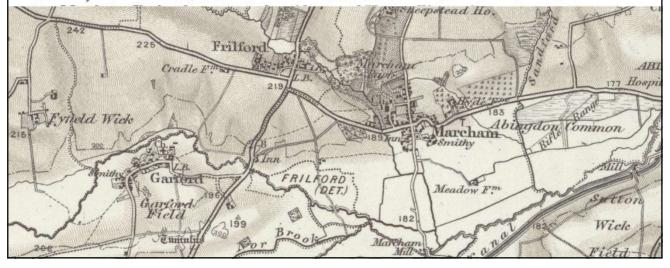








# MARCHAM, WITH FRILFORD AND GARFORD.

ARCHAM, with the Hamlets of FRILFORD and GARFORD, is a large Parish, situate about three miles west from Abingdon, and contained, in 1851, a population of 1197 inhabitants.







Marcham Park

(Denman College)



51

Marcham
Park
and its
Lake

Looking South East




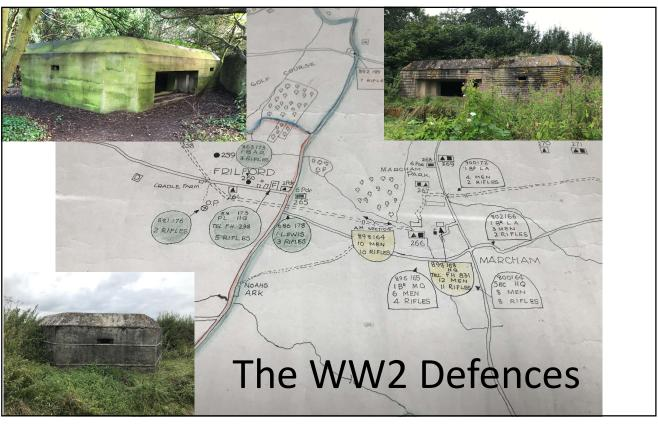
# The Wayside Cross War Memorial


The front of the plinth is inscribed

TO THE MEN WHO DIED FOR ENGLAND 1914 – 1918 1939 – 1945


The remaining faces of the plinth, are incised in turn with MARCHAM, FRILFORD and GARFORD.











# The Marcham Society

www.marchamsociety.org.uk